







••• What is the project? •

Connecting Woodside will make it easier and safer to travel around by foot and bike, transforming the area into a more attractive and accessible place for all.

expected outcomes of the project will also include health and environmental benefits for all people living in and visiting Woodside & Woodlands. Why Connecting Woodside? It is a Gateway to the city Car ownership is low - support people to walk and cycle for everyday journeys Sauchiehall Street Avenue St George's Cross Lots of complimentary and connecting projects and Forth and places Clyde Canal **GLASGOW CITY CENTRE** Subway Station Primary School Secondary School the Underline Existing Off road path the River at New City Main bus routes & stops Proposed Quiet way Kelvin New Car Club Parking Road The Underline

••• How will we do it?



Great places

Shaping places people can be proud of, making Woodside a more attractive place to live and visit.



Well-connected, quiet routes

A network of routes on quiet streets which are pleasant and safe to walk and cycle, supporting people in their everyday journeys.



Physically separated cycle routes

This will be achieved by improving the look, feel

and function of streets and spaces, reducing the

negative impacts of traffic volume and speed. The

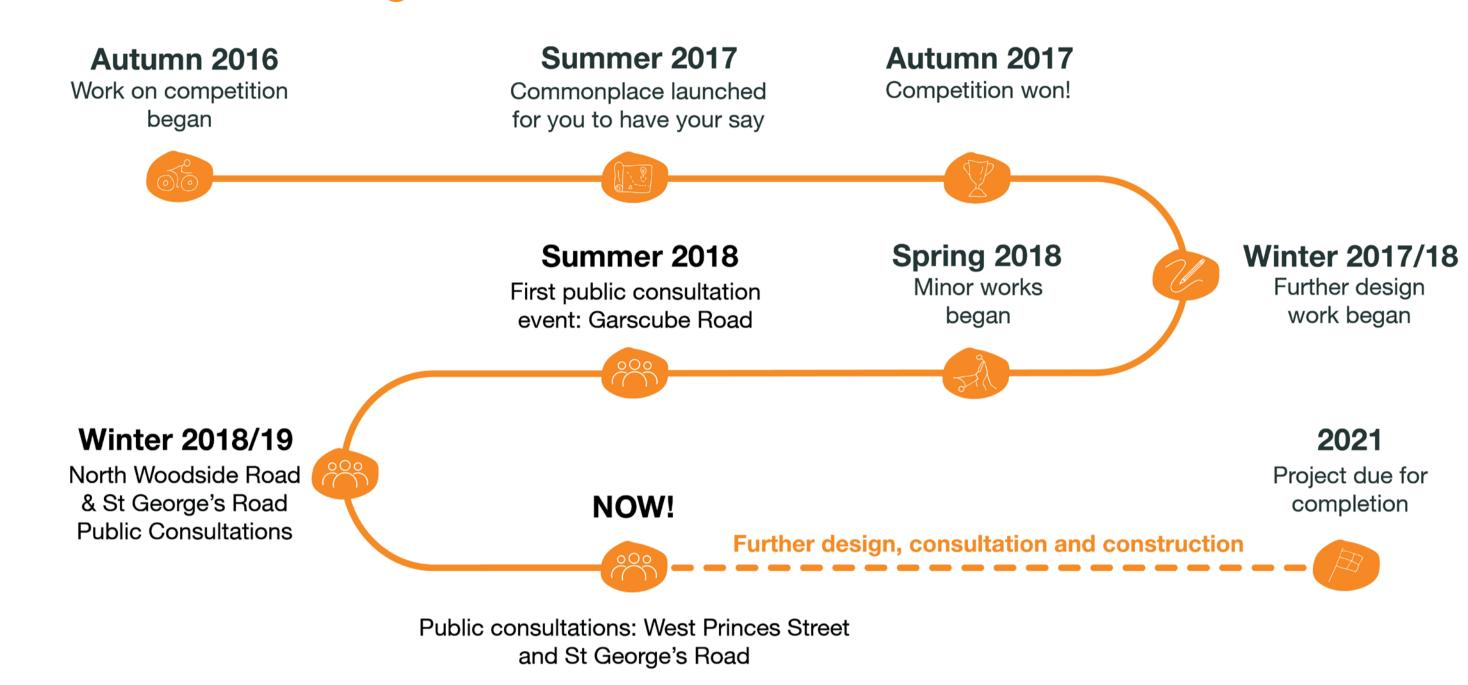
Improving safety for everyone using the street, with great public transport integration and connections beyond Woodside.



Encouraging walking + cycling

At least 5% of the project budget will go to activities and projects which encourage people to walk and cycle.

···· How did we get here?



•••• Who is behind the project?

Glasgow City Council

Glasgow City Council's
Neighbourhoods & Sustrainability
team has successfully won
major funding through Sustrans
Scotland's Places for Everyone
scheme (formerly Community
Links PLUS).



This project wouldn't be possible without the community - your passion for change, and your input into the design process!

Sustrans Scotland

Sustrans is the charity making it easier for people to walk and cycle.

Places for Everyone is a design competition, managed by Sustrans Scotland and funded by the Scottish Government. It seeks big, bold and innovative projects to restore the balance of Scotland's streets in favour of people walking and cycling.



Visit Glasgow.gov.uk/ConnectingWoodside to have your say!









20mph zone rolling out



Part 1 of the 20mph zone has been rolled out east of Maryhill Road. This is one of several measures to make this a place where people feel safe and comfortable making their everyday journeys. Part 2, covering the rest of the project area, is expected to be in place later this year.

120+ new bike parking spaces and counting



We've installed over 120 new bike parking spaces so you can lock your bike while you're out and about. This includes 8 secure spaces delivered in partnership with Queens Cross Housing Association.

> Can you think of a location which needs some bike parking?

More accessible streets



We've dropped kerbs in 22 locations, making it easier for everyone to get about in Woodside.

Is there a kerb you would like to see dropped? Let us know where!

2 new bike hire stations, with 1 to follow



2 new cycle hire stations have been installed, making it easier to use Glasgow's Next Bike hire scheme. Find them on Maryhill Road and Firhill Road. Want to find out more? Visit NextBike.co.uk/en/Glasgow

You said... "Hopehill Road closure - Make this permeable for cycling'

Hopehill Road

We've improved the pedestrian and cycle cut through on Hopehill Road, planting grass and trees. What do you think?







•••• When will it all happen?

Connecting Woodside is a big project, so it will be delivered in phases.

All work is expected to be completed by the end of 2021.



The map gives an idea of when construction begins on each phase, usually after about one full year's design and consultation work.



Visit Glasgow.gov.uk/ConnectingWoodside to have your say!









· · · How can you get involved?



Commonplace
allows you to leave
comments and
ideas on online map
of the area

The project team reads all your comments!

the total number of contributions on Commonplace so far...

1,860

Visit:
Glasgow.gov.uk/
ConnectingWoodside

Help us with the design process!
Got an idea for how to improve streets near you?

Not online?

For each phase of the Connecting Woodside project, we'll hold an event like this one where we show you our ideas and ask for your comments.

In June last year we held an event at Woodside Library about Garscube Road.

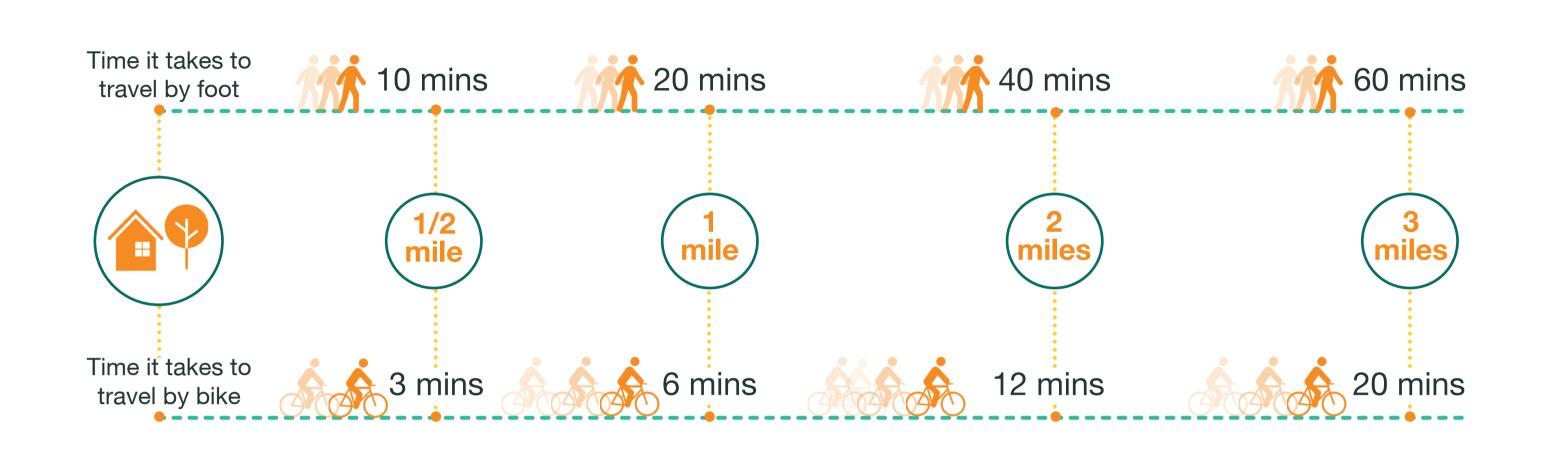
We've also spread the word at the Canal Festival, Queen's Cross Housing Association Tenant Open Day, regular Community Council meetings, and more! Look out for more events later in the year!



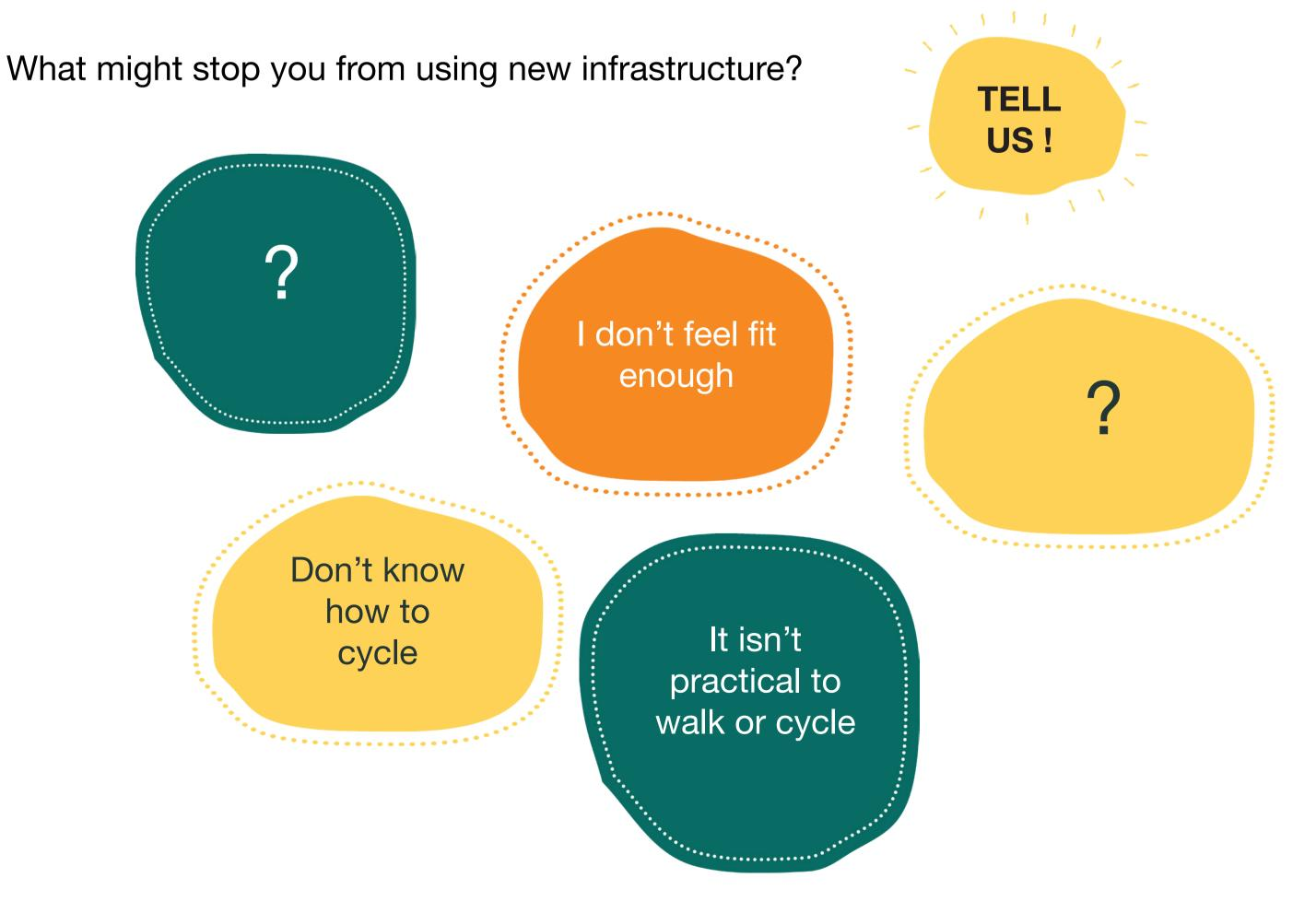


Local Resident?
You'll get a leaflet through your door to let you know about the latest consulations

···· Did you know? ·····



This project will create safer infrastructure for walking & cycling



Visit Glasgow.gov.uk/ConnectingWoodside to have your say!